# Marfells beach to Ure river



April 5th 2020


### Mussel point looking at Dotterel nesting site



Mussel point looking towards Cape Campbell



Example of Vehicle, Horse footprints and human footprints



Sheep outside farm boundary fences between mussel point and Cape Campbell



Before Canterbury gully



# Canterbury gully



South of Canterbury Gully



Heading to Long point




Looking north before Long point




# Long Point



#### Chancet rocks



#### **Chancet Rocks**



Between ward beach and the needles



Between ward beach and the needles. Stock Campsite



Between Ward beach and needles No farm boundary

fence



Looking south to the needles



# Stock marks at needles




Stock marks at the needles looking north



Looking north to the needles below the high tide



Looking south to the ure river to the needles









Sign south of flaxbourne river



Sign at the Ure river



#### Saltworks Pier







Human feces on beach



South of Pier









November 17 2021



No access at High tide



Access Point through a joining farm between long point and Cape Campbell



Acces point at Long point



# Farm Boundary fence

