Appendix B Schedule of Designated Land

ID No.	Map Number	Requiring Authority	Site Description	Legal Description	Designation
1	146	Minister of Defence	Woodbourne Air Base. SH 6	Pt Sec 166 Omaka RD. Blk XIV Cloudy Bay SD Marlborough RD. Pt Secs 72 & 73 Blk XIV. Pt Secs 74, 76, Omaka. Pt Lot 2, DP 2563. Pt Sec 166, Omaka. Pt Sec 73 Omaka RD. Blk XIV Cloudy Bay SD Pt old Omaka River Bed. Blk XIV Cloudy Bay SD Pt Lot 1, DP 3433. Pt DP 420. Pt Lots 5 & 6 DP 1326 Pt Sec 166 and Pt Old Omaka River Bed Blk XIV Cloudy Bay SD, Pt Secs 62 and 166 Omaka SD blk XIV Cloudy Bay SD Marlb RD	Defence Purposes (for explanation refer to Designation Area No. 1 at the end of Appendix B)
2	213	Minister of Defence	Woodbourne Air Base	Airspace	Defence Purposes-(for explanation refer to Designated Area No. 2 at the end of Appendix B)
3	156	Marlborough District Council	Middle Renwick Road	Part Lot 34 Deeds 18	Water Treatment Plant and Town Supply (Extension to existing designation to include 108 Middle Renwick Road - See DES0038)
4	162	Marlborough District Council	Rear of Fire Station	Lot 2 DP 4778	Road Re-alignment
7	156	Minister of Education	Springlands School, Aston St and Murphys Rd, Springlands, Blenheim.	Lots 48-52 and Pt Lots 54-56 DP 18 and Sec 1 Blk XVI Cloudy Bay S.D.	Primary School and Kindergarten
8	146	Meteorological Service of New Zealand	Sec 73 Blk XIV Cloudy Bay SD SO 4482	Sec 73 Blk XIV Cloudy Bay SD SO 4482	Meteorological Activities
9	146	Meteorological Service of New Zealand	Sec 73 Blk XIV Cloudy Bay SD SO 4482	Sec 73 Blk XIV Cloudy Bay SD SO 4482	Meteorological Activities
10	203	Meteorological Service of New Zealand	Adjacent to and within the Cape Campbell lighthouse	-	Meteorological Activities

ID No.	Map Number	Requiring Authority	Site Description	Legal Description	Designation
11	128	Minister of Education	Cnr Cotterill St and Campbells Rd, Tuamarina.	Secs 11, 18, 19 and Pt Secs 12, 13, 14, 15, 17 Village of Tuamarina.	Primary School
			Tuamarina School		
12	176	Minister of Education	Morse St, Wairau Valley	Sec 40 Blk IV Mount Olympus SD.	Primary School
			Wairau Valley School		
14	165	Minister of Education	Cleghorn St, Redwoodtown, Blenheim.	Pt Lots 17-19 and Lots 34-38.	Primary School
			Redwoodtown School		
15	165	Minister of Education	Weld St, Witherlea, Blenheim. Witherlea School	Pt Secs 18 & 19 Blk IV Taylor Pass SD and Lot 2 DP 2958.	Primary School (Alteration of existing designation - See DES0063)
16A	157	Minister of Education	Bohally Intermediate McLauchlan St	Pt sec 52 Omaka RD	Intermediate School
16B	157	Minister of Education	Marlborough Girls College Cnr McLauchlan and Nelson St	Pt sec 52 Omaka RD.	Secondary School
17	157	Minister of Education	Hutcheson St, Mayfield, Blenheim.	Pt Sec 50 Wairau RD	Primary School
			Mayfield School		
18	161	Minister of Education	Alfred St, Blenheim. Blenheim School	Lot 74 DP 15, Pt Lots 75,76, 77, 78, 79 and 80 DP15	Primary School
21	145	Minister of Education	High, Brook and Havelock . Sts. Renwick	Pt Sec 163 Wairau SD Sec 167 Wairau SD Sec 10 Blk XIII Cloudy Bay SD. Stopped Road.	Primary School and Playcentre
			Renwick School	зр. зторрей коай.	
23	138	Minister of Education	Hammerichs Rd, Raupara.	Lots 1 and 2 DP 1288 Blk X Cloudy Bay SD	Primary School
			Raupara School		
24	140, 141	Minister of Education	Ferry Rd, Spring Creek Spring Creek School	Lot 2 DP 2051, Lots 65 - 72 DP 485, Pt Sec 50 Wairau West RD, and Pt Lot 2 DP 961	Primary School and Playcentre
25	140	Minister of Education	Cnr Fell and Vickerman Sts, Grovetown.	Lots 1, 2 and 16 DP 1359 Blk XI Cloudy Bay SD	Primary School
			Grovetown School		

ID No.	Map Number	Requiring Authority	Site Description	Legal Description	Designation
26	163	Minister of Education	School Rd, Riverlands. Riverlands School	Pt Lot 2 DP 1232 and Pt Lot 23 DP 16 and Lot 2 DP 3694	Primary School (Extension to existing designation to include 17 School Road - See DES0035).
27	153	Minister of Education	New Renwick Rd, Fairhall	Pt Sec 20 Omaka SD, and Lots 1-3 DP 1239.	Primary School
			Fairhall School		
28	132	Minister of Education	Pine Valley Rd, Pine Valley, Pine Valley School	Lot 3 of 2 Blk XVIII Pine Valley SD	Outdoor Education Centre
29	200	Minister of Education	Newcome, Wakefield (SH1) and Foster Sts, Seddon	Sec 8 and Pt Secs 1 & 9 Blk XII Town of Seddon	Primary School and Playcentre
			Seddon School		
30	201	Minister of Education	Cnr Carroll and Duncan Sts, Ward	Sec 14 Blk VII Town of Ward	Primary School
			Ward School		
31	161	Minister of Education	Whitney St, Blenheim Whitney Street School	Lots 5-7 and Pt lot 10 DP4, Pt Lots 2 and 5 DP 1236, Lot 2 DP 794, Pt Sec 4 Omaka RD.	Primary School and Playcentre
33	161, 162	Minister of Education	Stephenson, Scott and Francis Streets, Whitney, Blenheim. Marlborough Boys College	Lot 1 DP 8651, Pt Lot 1 DP 350, Pt Lot 3 DP 350,Pt DP 448,Lots 1 - 3 DP 1173, Pt DP 383, Pt Lot 1 Deeds 21.	Secondary School and College park
			conogo	Lot 1 DP 1497, Lot 1 DP 2220, Lot 5 DP 1489.	
				Pt lots 12 DP 52, Pt Lot 13 DP 52, Pt Lot 14 DP 52, Lots 15 - 19 DP 52, pt Sec 2 Omaka Dist, Pt Lot 21 DP195, Lot 1 DP 1151, Pt Lot 24 DP 429, Pt Lot 21 DP 429, Lots 19 & 20 DP 429, Lots 22 & 23 DP 429, Pt Lots 4 & 5 DP 429.	
34	162	Minister of Police	8 Main St, Blenheim.	Part Lot 1 DP 430 & Sec 98 Blk XVI Cloudy Bay SD	Police Station
35	145	Minister of Police	65A High St, Renwick	Lot 2 being part of a subdivision of Pt Lots 267, 268, 276 and277 DP 5A.	Community Policing Centre
36	140, 141	Telecom New Zealand Limited	Ferry Rd, Spring Creek.	Pt Lot 93 DP 12 Blk Cloudy Bay SD	Telecommunication and Radio Communication & Ancillary Buildings

ID No.	Map Number	Requiring Authority	Site Description	Legal Description	Designation
37	162	Telecom New Zealand Limited	Main St, Blenheim.	Sec 2 & 3 SO 6756 Blk XVI Pt Sec 1 Dist Omaka, Borough of Blenheim	Telecommunication& Radio Communication & Ancillary Buildings
38	206	Telecom New Zealand Limited	Benmore, Sth of Ure River.	Scenic Reserve, Sec of BIks III, IV & IX, Whernside SD	Telecommunication& Radio Communication & Ancillary Buildings
39	187	Telecom New Zealand Limited	Jamies Knob, Cnr Redwood Pass Rd	Pt Sec 7 Pt DP 299 SO 4684 Blk Clifford Bay SD	Telecommunication& Radio Communication & Ancillary Buildings
40	162	Telecom New Zealand Limited	Stuart St, Blenheim.	Lot 16 DP 305341	Blenheim Microwave Station.
					(Uplifting of designation over part of road being Timandra Place, Blenheim, leaving the balance of the designation on Lot 16 DP 305341 - See DES0028)
42	145	Telecom New Zealand Limited	High St Renwick	Sec 2 SO 6760 Blk XIII Cloudy Bay SD	Renwick Exchange
43	179	Telecom New Zealand Limited	Avon Valley Rd, Waihopai.	Pt Sec 2 Blk XIV Avon SD	Waihopai Exchange
44	201	Telecom New Zealand Limited	Seddon St, Ward.	Sec 5 Blk IX Twn of Ward	Ward Exchange
45	205	Telecom New Zealand Limited	SE of Ward	Pt Sec 8 Blk IX Cape Campbell SD	Ward Microwave Station
46	196	Telecom New Zealand Limited	Black Birch Observatory Site	Pt Run 16B, Blk VIII, Hodder SD & Pt Sec 1 Blk XIX Taylor Pass SD	Black Birch Range Landmobile Radio Station
47	200	Telecom New Zealand Limited	4 Richmond St, Seddon	Secs 1&2 SO 6761 Blk X Clifford Bay SD	Seddon Exchange
48	155	Telecom New Zealand Limited	SW Blenheim/Wither Hills	Lots 1&2 DP 2833 Blks IV and V Taylor Pass SD	Vernon Telepaging/ Landmobile Radio Station
49	205	Telecom New Zealand Limited	Weld Cone, SW of Ward Township.	Sec 2 SO 6530 Blk IX Cape Campbell SD	Weld Cone Microwave / Land Mobile Radio Station
50	128	Marlborough District Council	Taumarina	Lot 1 Dp 1442 PN 141057 & Sec 122 SO 6146 Gaz 1984 pg 659 PN 141057	Tuamarina Cemetery
51	165	Marlborough District Council	Cnrs Wither and Maxwell Rds	Pt Sec 25 Blk III Taylor Pass SD Gaz 1982 p336	Omaka Cemetery

ID No.	Map Number	Requiring Authority	Site Description	Legal Description	Designation
52	165	Marlborough District Council	Cnrs Wither and Maxwell Rds	Lot 2 Cemetery Reserve Gaz 1982 p 336 Sec 8 Blk III Taylor Pass SD Cemetery Reserve Ga	Omaka Cemetery
53	146, 152	Marlborough District Council	New Renwick Rd, Fairhall	Pt Lot DP 4468 PN 162624	Fairhall Cemetery
54	199	Marlborough District Council	Marama Rd, Seddon	Sec 9 Blk XIII Clifford Bay.	Seddon Cemetery
55	201	Marlborough District Council	SH1, Ward.	Sec 21 Blk VI Cape Campbell SD PN 181569	Ward Cemetery
56	162	Marlborough Electric Limited	Alfred St Blenheim	Lot 1 DP 2026.	Administration Building
57	162	Marlborough Electric Limited	Alfred St Blenheim	Sec 230 Omaka SD	ROW Access
58	164, 165	Marlborough Electric Limited	Taylor Pass Rd, Blenheim	Lot 1 DP 4054 Pt Sec 24, 25 Blk III and Sec 32, 33 Blk III	Industrial Park
59	156	Marlborough Electric Limited	Old Renwick Rd, Blenheim	Lots 5, 6 DP 401	System control and Substation
60	200	Marlborough Electric Limited	Fearon St, Seddon	Lot 1 DP 7437	Substation and Depot
61	200	Marlborough Electric Limited	SH 1, Seddon	Lot 1 DP 3464	Switch Station
62	169	Marlborough Electric Limited	SH 1 Riverlands	Lot 16 DP 4721	Substation and Switch Station
63	146	Marlborough Electric Limited	Old Renwick Rd, Rapaura	Lot 3 DP 5599	Substation
64	140, 141	Marlborough Electric Limited	Rapaura Rd, Spring Creek	Lot 1 DP 2435 Pt Sec 50 Blk XI Cloudy Bay SD	Substation
65	144	Marlborough Electric Limited	SH 63 Renwick	Lot 1, 3 DP 4496	Substation
66	165	Marlborough Electric Limited	Hospital Rd, Blenheim	Lot 2 DP 5875	Substation
67	157	Marlborough Electric Limited	Nelson St Blenheim	Lot 1 DP 5917	Substation
68	201	Marlborough Electric Limited	Cnr Seddon and Carroll Sts, Ward	Sec 10 Blk XIII Twn of Ward	Substation
69	128	Marlborough Electric Limited	Hunter Rd, Tua marina	Lot 1 DP 4156	Switch Station
70	156	Marlborough Electric Limited	Old Renwick Rd, Blenheim	DP 1065 pt sec 67 Blk XVI Cloudy Bay SD	Diesel Generation Stn

ID No.	Map Number	Requiring Authority	Site Description	Legal Description	Designation
71	175	Marlborough Electric Limited	Waihopai Electric	Pt Sec 137, 138 Dist Waihopai Sec 2 Blk XVI Avon SD; Sec 3, 4 Blk XVI Pt DP 1081 Blk XVI Pt Sec 50, 96, 97, 98 Dist Waihopai DP 1044 Blk XVI Avon SD Pt Sec 49 Dist Waihopai.	Waihopai River Power Scheme
72	172, 190, 191	Marlborough Electric Limited	Branch, Wairau Valley	Lot 12 DP 6494, Sec 1 SO 6339 Patriarch SD Lot 11 DP 6494 Lots 9 & 8 DP 6493	Branch River Power Scheme
73	190	Marlborough Electric Limited	Branch, Wairau Valley	Lots 1 and 4 DP 6492 Sec 10 Blk XVI Patriach SD Sec 1 SO 6338 Sec 9 Blk XVI Pt Sec 6 Blk XVI	Branch River Power Scheme
74	162	Marlborough Electric Limited	Cnr Seymour and Francis Sts Blenheim	Lot 2 DP 4869, Sec 139 Blk XVI Cloudy Bay SD	Future Substation
75	161	Marlborough Electric Limited	Alfred St Blenheim	Lot 3 DP 5473	Substation
76	161	Marlborough Electric Limited	Arthur St, Blenheim	Pt DP 78	Substation
77	162	Marlborough Electric Limited	Queen St, Blenheim	DP 453 and DP 557	Substation
78	161	Marlborough Electric Limited	Seymour St, Blenheim	Pt DP 804, Pt Lot 1 DP 1727	Substation
79	162	Marlborough Electric Limited	Kinross St, Blenheim	Lot 2 DP 5935	Substation
80	162	Marlborough Electric Limited	Wynen St, Blenheim	Lot 1 DP 5923	Substation
81	162	Marlborough Electric Limited	First Lane, Blenheim	Pt Lot 6 DP 3027	Substation
82	145	Marlborough District Council	High St, Renwick	Lot 1 DP 4579	Renwick Museum and Library
83	156	Transpower	Cnr Thomsons Ford Road and Old Renwick Road, Blenheim	Sec 1 SO 4246 Lot 1 DP 8572, Pt Sec 1 SO 6959	Substation
84	170	Marlborough District Council	Blenheim Sewage Treatment Plant, Hardings Road	Pt Sec 8 Opawa Dist, Pt Sec 2 & 5 Blk I Clifford Bay SD, Pt Sec 25 & 28 Opawa Dist, Lot 1 DP 3199 and Pt Section 24, Block II Wairau Registration District	Blenheim Sewage Treatment Plant
86	176	Marlborough District Council	Church Lane, Wairau Valley	Lot 1 DP 9728	Transfer Station Site Alteration to the location of existing designation (see DES0032).
87	201	Marlborough District Council	Cnr Seddon and Carroll Sts, Ward	Pt Sec 10 Blk XIII Town of Ward	Transfer Station Site

ID No.	Map Number	Requiring Authority	Site Description	Legal Description	Designation
88	Numerous	Marlborough District Council	Wairau River	-	Floodway purposes and river control works in accordance with Appendix F
89	Numerous	New Zealand	-	-	Railway Purposes
		Railways Corporation			(Designation altered re Awatere Bridge replacement - see DES0010)
					(Designation altered re Ōpaoa Bridge replacement)
					(Designation altered re Main North Line see DES0078)
					(Designation altered re Tar Barrel, Ward see DES0079)
90	Numerous	New Zealand Transport Agency	State Highway No 1 State Highway No 6	-	State Highway Purposes (refer to explanation at the end of Appendix B)
			State Highway No 62		(New Designation and
			State Highway No 63		alteration to existing Designation re Awatere Bridge replacement - see DES0008 and DES0009)
					(Part of designation over Sinclair Street, Blenheim uplifted)
					(Alteration to existing Designation to allow south bound passing lane at Riverlands - See DES0013)
					(Alteration to existing Designation re Seventeen Valley Passing Lane - see DES0014)
					(Alteration to existing Designation re Dashwood Passing Lane - see DES0015)
					(Alteration of existing Designation re construction of a northbound passing lane between Rapaura Road and Spring Creek bridge see DES0016)
					(Alteration to existing Designation re Speeds Road/Para Road Passing Lane - see DES0017)
					(Alteration of existing designation re: alignment of State Highway 1 at Lions Back, Seddon
					(DES0041) (Alteration of existing designation re: alignment of State

					Highway 6, Sneiders Creek Bridge, Okaramio - see DES0043)
90 (Cont)	155, 165,	Marlborough	Wither Hills Soil		 see DES0043) (Alteration of existing designation re upgrade of State Highway 6, Bells Road and St Leonard Road intersection - see DES0049) (Alteration of existing designation re upgrade of Dashwood Pass overbridge and realignment of State Highway 1 - see DES0050) Alteration of existing designation re: upgrade of the Intersection of State Highway 1 and Alabama Road, Blenheim - see DES0051) (Alteration of existing designation to add an additional 384 square metres of land on the corner of State Highway 62 at Spring Creek - See DES0065) (Addition of State Highway 1 and State Highway 1 and State Highway 62 at Spring Creek - See DES0067) (Alteration of existing designation for State Highway 62 at Spring Creek - See DES0067) (Alteration of existing designation for State Highway 1 to provide for a new (additional) bridge and realigned approaches over the Opaoa River - see DES0075)
71	166, 168, 170, 185	District Council	Conservation Reserve		(Alteration to existing designation boundary of Wither Hills Farm Park to more accurately reflect the existing Soil Conservation Reserve- see DES0077)
92	127, 129	Marlborough District Council	Pukaka Floodway		Floodway purposes and river control works in accordance with Appendix F
93	126, 127, 129, 130	Marlborough District Council	Wairau Diversion	-	Floodway purposes and river control works in accordance with Appendix F
94	129, 170	Marlborough District Council	Lower Wairau River	-	Floodway purposes and river control works in accordance with Appendix F
95	Numerous	Marlborough District Council	Upper Opawa	-	Floodway purposes and river control works in accordance with Appendix F
96	155, 159, 170	Marlborough District Council	Roses Overflow	-	Floodway purposes and river control works in accordance with Appendix F

07	1/0 1/0	Marilaanaurah			
97	162, 163, 169, 170	Marlborough District Council	Lower Opawa	-	Floodway purposes and river control works in accordance with Appendix F
98	166, 167, 169	Marlborough District Council	Riverlands	-	Floodway purposes and river control works in accordance with Appendix F
99	155, 166	Marlborough District Council	Sutherlands	-	Floodway purposes and river control works in accordance with Appendix F
100	165, 168	Marlborough District Council	Rifle Range	-	Floodway purposes and river control works in accordance with Appendix F
101	157, 161, 162, 164	Marlborough District Council	Taylor	-	Floodway purposes and river control works in accordance with Appendix F
102	146, 147	Marlborough District Council	Fairhall	-	Floodway purposes and river control works in accordance with Appendix F
103	144, 147	Marlborough District Council	Omaka	-	Floodway purposes and river control works in accordance with Appendix F
104	140, 141	Marlborough District Council	Peninsula Road	-	Sewage Treatment Plant
105	200	Marlborough District Council	Seddon Transfer Station	Sec 13 SO 1383 CT 5B/236	Transfer Station Site
106	164	Marlborough District Council	Wither Road	Pt Sec 15 SO 1166 & Part River Reserve	Refuse Transfer Station
107	155, 168, 185	Marlborough District Council	Taylor Pass Road	CT 4C/1259	Bluegums Landfill
108	157	Marlborough District Council	McLauchlan Street	Lot 1 DP 2777 & Section 1 SO 498432	Sewage Pumping Station (Designation altered - see DES0076)
109	158	Marlborough District Council	Budge Street	Lot 1 DP 1351	Sewage Pumping Station
110	158	Marlborough District Council	Lane Street	Lot 1 DP 1348	Sewage Pumping Station
111	158	Marlborough District Council	Bomford Street	Pt Lot 1 DP 1347	Sewage Pumping Station
112	158	Marlborough District Council	Gascoigne Street	Lot 1 DP 1350	Sewage Pumping Station
113	161	Marlborough District Council	Purkiss Street	Lot 1 DP 2770	Sewage Pumping Station
114	162	Marlborough District Council	Symons Street	Pt Lot 2 DP 3893	Sewage Pumping Station

ID No.	Map Number	Requiring Authority	Site Description	Legal Description	Designation
115	161	Marlborough District Council	George Street	Lot 1 DP 1349	Sewage Pumping Station
116	162	Marlborough District Council	Stuart Street	Pt Sec 46 Opawa SD	Sewage Pumping Station
118	163	Marlborough District Council	Alabama Road	Lot 1 DP 5727	Sewage Pumping Station
119	158	Marlborough District Council	Pitchell Street	Lots 1 & 2 DP 5866	Water Pumping Station
120	161	Marlborough District Council	Graham Street	Lot 4 DP 7236	Water Pumping Station
121	161	Marlborough District Council	Beaver Road	Lot 1 DP 4489	Water Pumping Station
122	165	Marlborough District Council	Wither Road	Pt Sec 1 Blk III Taylor Pass SD	Water Pumping Station
123	144	Marlborough District Council	Boyce Street, Renwick	Lot 1 DP 4652	Water Pumping Station
124	144	Marlborough District Council	Terrace Road	Lot 1 DP 465 & Lot 1 DP 5238	Water Pumping Station
125	169	Marlborough District Council	Malthouse Road	Legal Road	Water Pumping Station
126	176	Marlborough District Council	Wairau Valley Township	Sec 77 Blk IV Mt Olympus SD	Water Pumping Station
127	126	Marlborough District Council	Speeds Road	Sec 161 Picton SD and Section 1 SO 434637	Water Pumping Station
128	131	Marlborough District Council	Rarangi	Lot 1 DP 8662	Water Pumping Station
129	157	Marlborough District Council	Old Renwick Road	Sec 71 Blk XVI Cloudy Bay SD	Flood Pump Station
130	157	Marlborough District Council	Parker Street	Pt Lot 1 DP 6572	Pumping Station
131	157	Marlborough District Council	Nelson Street	Pt Lot 2 DP 5503 & Pt Lot 15 DP 1530	Flood Pumping Station
132	159	Marlborough District Council	Budge Street	Sec 118 Blk XVI Cloudy Bay SD	Flood Control Structure
133	161	Marlborough District Council	Boyce Street	Lot 22 DP 3414	Flood Pumping Station
134	161	Marlborough District Council	Monro Street	Sec 134 BLK XVI, Lot 1 DP 5786, Pt Lot 2 DP 1482	Flood Pumping Station
135	161	Marlborough District Council	Andrew Street	Legal Road	Flood Pumping Station
136	162	Marlborough District Council	Park Terrace	Pt Lot 2 DP 3893	Flood Pumping Station

ID No.	Map Number	Requiring Authority	Site Description	Legal Description	Designation
137	162	Marlborough District Council	Symons Street	Pt Lot 2 DP 3893	Flood Pumping Station
138	162	Marlborough District Council	Horton Street	Lot 31 DP 4921	Flood Control Structure
139	155	Marlborough District Council	Wither Farm	Sec 2 of 8 Blk IV Taylor Pass SD	Water Reservoir
140	196, 197	Marlborough District Council	Black Birch	Sec 1 7029 & Pt Sec 1 Blk XIV Taylor Pass SD	Water Supply Catchment
141	165	Marlborough District Council	Leafmare Subdivision	-	Flood Control Structure
142	165	Marlborough District Council	Harling Park	Lot 1 DP 4996 and Lot 3 DP 8450	Flood Control and Detention Area
143	169	Marlborough District Council	Riverlands	Pt Lot 1 DP 5686	Water Supply Reservoir
144	175	Marlborough District Council	Parsons Road	Lot 4 DP 3935	Quarry
145	200	Marlborough District Council	Seddon Fire Station	Sec 12 Blk XIV Town of Seddon	Fire Station
147	127, 130	Marlborough District Council	Pembers Road	Pt Sec 8 Marshlands Run	Quarry
150	132	Marlborough District Council	Fabians Quarry	Pt Sec 4 Blk IX Onamalutu SD	Quarry
151	134	Marlborough District Council	Langley Dale	Pt Lot 1 DP 7107	Quarry
152	135	Marlborough District Council	Kaituna Quarry	Pt Lot 3 DP 7195	Quarry
154	126	Marlborough District Council	Barnetts Quarry	Pt Sec 6 Raydale Run North Bank of Wairau District	Quarry
155	205	Broadcast Communications Limited	Weld Cone	Pt Lot 1 DP 8409	Telecommunications and Broadcasting
157	161	Minister for Courts	Blenheim Courthouse	Sec 4 SO 1640	Courthouse
158	162	Marlborough District Council	Railway Land East of Grove Road	SO 4971	Carpark No longer applies to Lot 1 DP 11967
159	162	Marlborough District Council	Railway Land East of Grove Road	Pt Lot 2 DP 3893 SO 4971, Lot 2 DP 7883	Carpark
160	162	Marlborough District Council	Railway Land East of Grove Road	Legal Road	Carpark
161	Combined into 90	New Zealand Transport Agency	Railway Land East of Grove Road	Pt Lot 2 DP 3893 SO 4971	State Highway

ID No.	Map Number	Requiring Authority	Site Description	Legal Description	Designation
162	Combined into 89	New Zealand Railways Corporation	Railway Land East of Grove Road	Pt Lot 2 DP 3893 Legal Road, Lot 1 DP 7994	Railway Purposes
163	162	Marlborough District Council	Railway Land East of Grove Road	Pt Lot 2 DP 3893 SO 4971	Road
164	162	Marlborough District Council	Wynen Street Carpark	Lot 1 DP 5265	Carpark
165	162	Marlborough District Council	10 Kinross Street	Lot 1 & 2 DP 2918, Lot 6 DP 1507	Proposed Carpark
166	162	Marlborough District Council	Alfred Street	Pt Lot 1 DP 1420, Lot 2 DP 1420, Lot 2 DP 1053, Pt DP 134, Lot 1 DP 8803, Pt DP 124, Pt DP 358, Lot 3 DP 1053	Carpark
167	158	Marlborough District Council	Cnr Bomford and Auckland Streets	Lot 5, DP 1466 and Lot 6 DP 1466	Town Water Supply Treatment Extension of
					designation to include adjoining property - See DES0033.
168	138	Marlborough Lines Limited	287 Hammerichs Road	Lot 1 DP 2323	Substation
169	5	Airways Corporation of New Zealand Ltd	Mt Robertson	Part Lot 9 SO 5876 Block XVI, Linkwater Survey District	Air Navigation Aid (see file DES0007) for conditions)
170	155, 185	Marlborough District Council	The Ned	Lot 5 DP 11451	Radio/ communication, telecommunicationan d broadcasting and ancillary and associated purposes. (See DES0022)
171	124	Marlborough District Council	Mt Riley	SO5479	Radio/ communication, telecommunicationan d broadcasting and ancillary and associated purposes. (See DES0019)
172	155, 168	Marlborough District Council	Wither Hills	Lot 1 DP8914 Sec 8 Blk IV Taylor Pass SO. Lot 198 DP 319588. Lot 195 DP 309561. Lot 198 DP 331969.	Radio/ communication, telecommunicationan d broadcasting and ancillary and associated purposes. (See DES0018)
173	5	Marlborough District Council	The Elevation	Lot 3 DP 7691	Radio/ communication, telecommunicationan d broadcasting and ancillary and associated purposes. (See DES0020)

ID No.	Map Number	Requiring Authority	Site Description	Legal Description	Designation
174	155	Broadcast Communications Limited	Wither Hills	Lot 1 DP 2833	Telecommunications and broadcasting
175	164	Marlborough District Council	Resource Recovery Centre, Taylor Pass Road	Sec 1 SO 379599	Resource Recovery Centre and Transfer Station
176	168	Marlborough District Council	Wither Hills	Lots 613 & 615 DP 409373	Water Reservoir Alteration to the designation as it applies to the access to the Wither Hills High/Low Reservoir site - (See DES0052)
177	169, 170	Marlborough Lines Limited	23 Cloudy Bay Drive	Lot 4 DP 404704 (CFR 416308)	Substation (See DES0045)
179	179	Marlborough Lines Limited	Waihopai Valley Road	Lot 1 DP 806 (CFR MB24/42)	Substation (See DES0047)
181	122	Marlborough District Council	Elevation, Picton	Lot 1 DP 4438	Water Reservoir (See DES0054)
182	199, 200	Marlborough District Council	Wakefield Street, Seddon	Lot 3 DP 307524	Seddon Water Treatment Plant (See DES0073)

Designated Area No 1 - Explanation

To be utilised for any or every purpose required by Section 5 of the Defence Act 1990, as follows:

- a) The defence of New Zealand, and of any area for the defence of which New Zealand is responsible under any Act;
- b) The protection of the interests of New Zealand, whether in New Zealand or elsewhere:
- c) The contribution of forces under collective security treaties, agreements or arrangements;
- d) The contribution of forces to, or for any of the purposes of, the United Nations, or in association with other organisations or states and in accordance with the principles of the charter of the United Nations.
- e) The provision of assistance to the civil power either in New Zealand or elsewhere in time of emergency; and
- f) The provision of any public service.

The designated area includes explosive storage facilities which require a safety separation radius of 220m centred on No. 1 Bomb Store.

The next page is App B - 13

Designated Area No 2 - Explanation

Woodbourne Airport Height Restrictions

a) Main Runway 07/25

The main runway is 1425 metres long and 45.7 metres wide and is orientated on a bearing of $86^{\circ}00'$ True and has a sealed surface.

b) Main Strip

The main strip is currently 1545 metres long and 152.5 metres wide and contains the main runway symmetrically within it.

c) Parallel Grass Runway 07/25

Running parallel to the main sealed runway 07/25 is a grass strip of 1545 metres by 150 metres. Transitional side slopes and take-off climb/approach fans originate from this strip in the same manner as for the main runway. The close proximity of this parallel runway to the main runway means that these protection surfaces do not appear at the scale used for the planning maps. It is, however, displayed on the larger map held at the Council.

Subsidiary Strip 10/28

The subsidiary strip is 1335 metres long and 45 metres wide and is orientated on a bearing of 121°53' True.

d) Take-off Climb/Approach Slopes

There is a take-off climb/approach slope arising at a specific gradient from the level of the lowest part of the strip. Each take-off climb/approach slope extends over a horizontal distance specified below and is symmetrically disposed about the extended centre line of the strip with its sides diverging uniformly outward at a rate of 15% (8°32') from the corners of each strip end. In the case of the turning flight path surface a 4.6 metre step down occurs at the commencement of the turn and the whole width of the surface then continues.

e) Main Take-off Climb/Approach Slopes

Each of the two take-off climb/approach slopes off the main strip rises at a gradient of 1.6% (1 in 62.5) over a horizontal distance of 15000 metres. In addition there is a curved take-off climb surface with its origin at the western end of the main strip. The base line is 152.5 metres wide and extends straight ahead for a distance of 914 metres then curves right on a centre line radius of 1295.4 metres until it intercepts the 45 metres horizontal surface. The slope of this surface has a gradient of 1.6% (1 in 62.50). From point of commence of turn there is a 4.6 metre vertical step down across the full width of the fan and the gradient then continue on from this lower level at 1.6%

f) Subsidiary Strip Take-off Climb/Approach Slopes

Each of the two take-off climb/approach slopes off the subsidiary strip rises at a gradient of 2% (1 in 50) over a horizontal distance of 2500 metres.

g) Transitional Slopes

These extend upwards and outwards from both the sides of each approach slope and the length of the strip edge, rising at a gradient of 14.3% (1 in 7) to intercept the horizontal surface.

h) Horizontal Surface

The horizontal surface is a horizontal plane, with a height of 45 metres above the established airport datum and extending 4000 metres from all four sides of the strip edge. Where ground

rises so that it penetrates or becomes close to the horizontal surface, then, with the written permission of the Director of Civil Aviation, this surface may be adjusted in conformity with the ground so as to provide a vertical clearance of 10 metres above ground level.

i) Conical Surface

The conical surface extends from the periphery of the horizontal surface upwards and outwards at a slope of 5% until a height of 150 metres above the airfield datum is reached. Where ground rises so that it penetrates or becomes close to the conical surface then this surface may, with the written permission of the Director of Civil Aviation, be adjusted in conformity with the ground so as to provide vertical clearance of 10 metres.

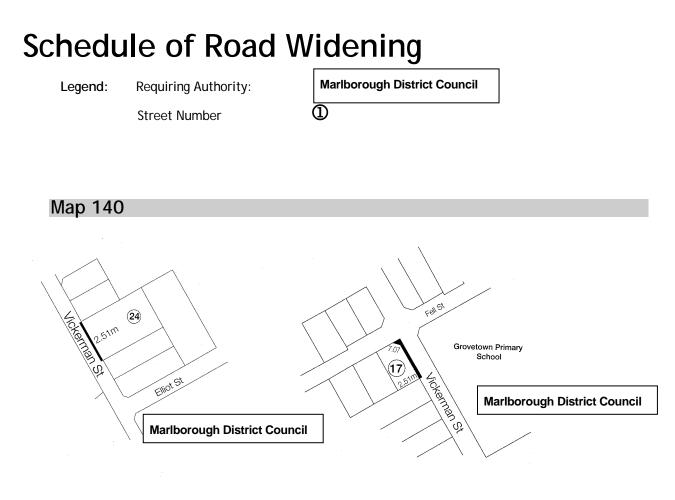
Note:

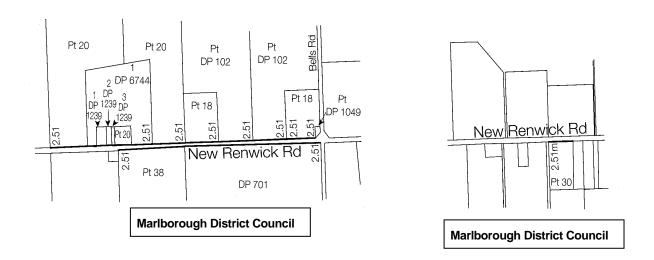
All height restrictions are based on Civil Aviation (AC 139.06A) obstacle limitation surfaces.

All elevations in this notice are provided in metres above average mean sea level unless otherwise stated.

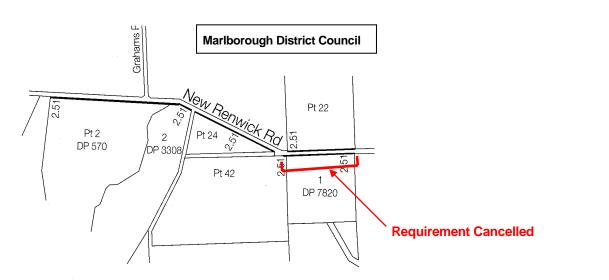
Designation for State Highways - Description of State Highway Purposes

To control, manage and improve the state highway network including planning, design, research, construction and maintenance relating to all land within the designation. Such activities may involve realigning the road, altering its physical configuration, culverts, bridges and associated protection works.

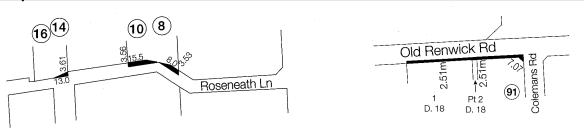


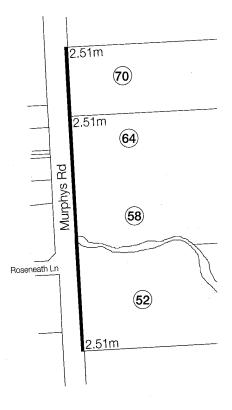


<u>Арр В - 15</u>



Map 156



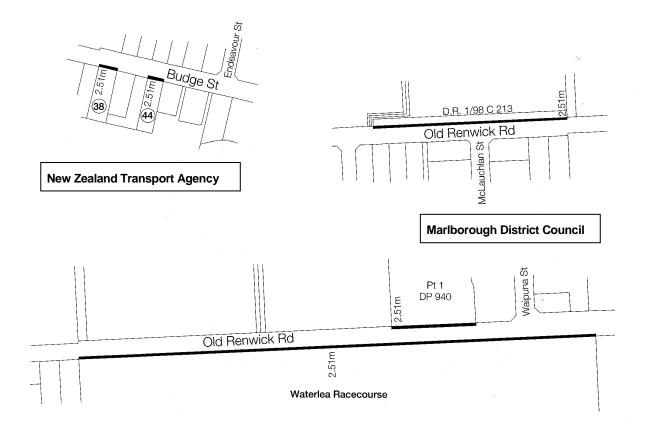


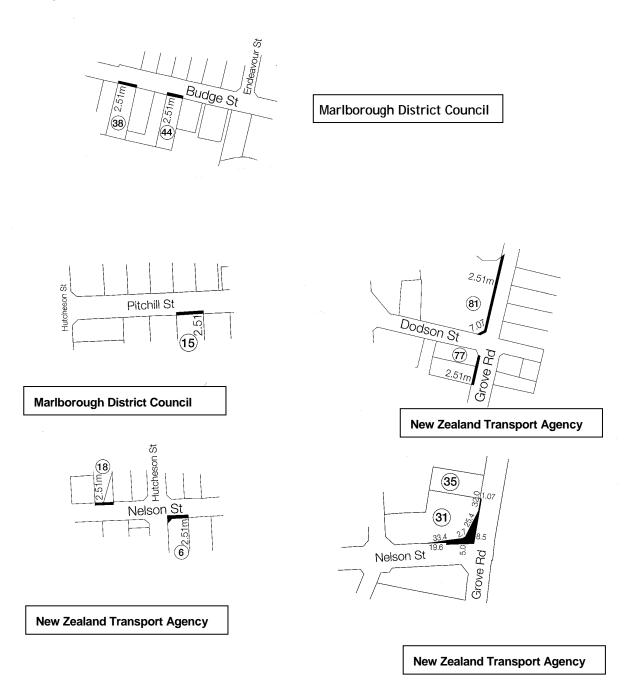
Map 156 (cont)

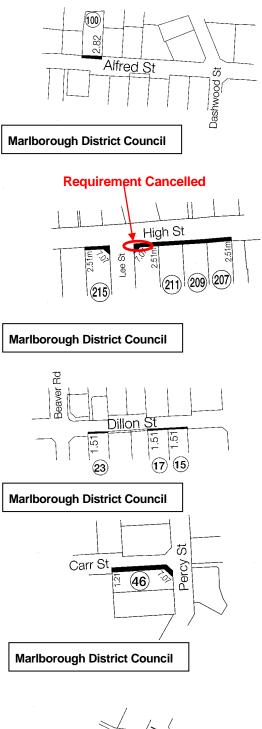


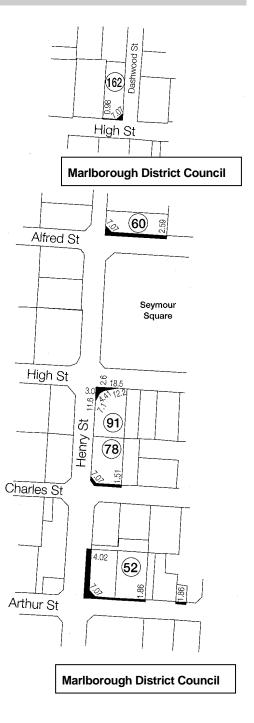
Marlborough District Council

Map 157



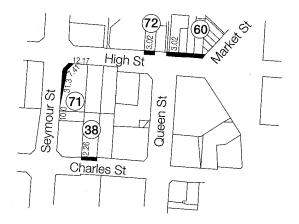








Map 161/162

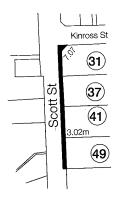


Marlborough District Council

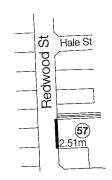
Map 162

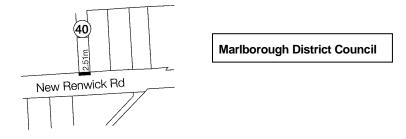


Marlborough District Council

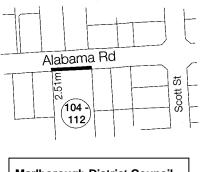


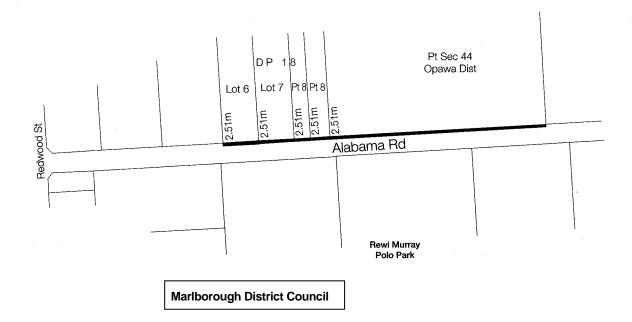
Marlborough District Council





Map 166





Wairau/Awatere Resource Management Plan